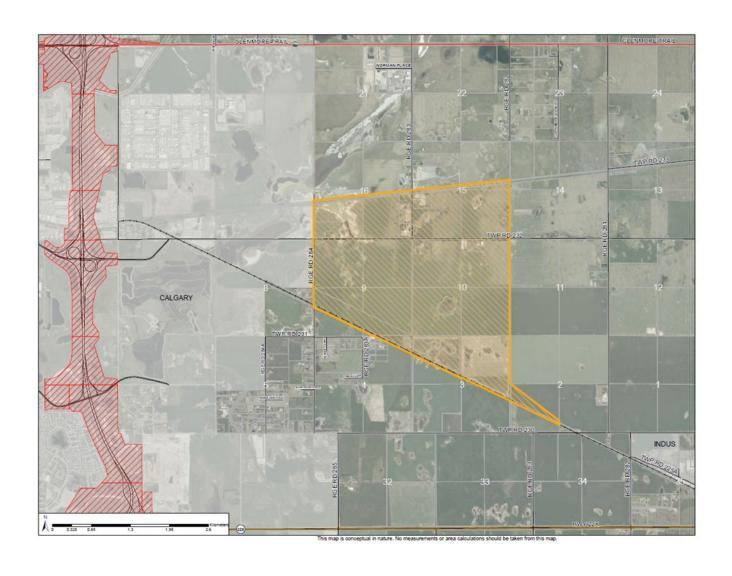
# Engagement Summary

Prairie Gateway Area Structure Plan



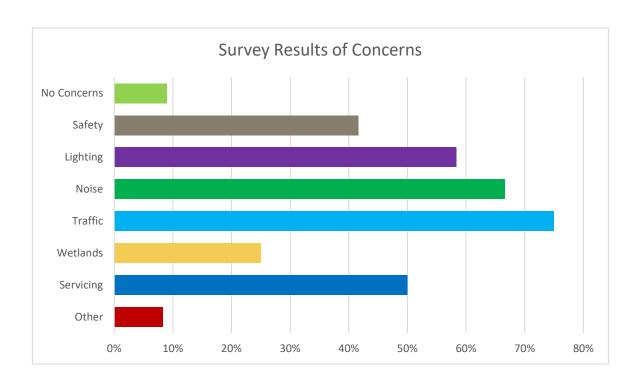
## **CONTENTS**

1	ENGAGEMENT FINDINGS	.2
2	PROJECT SUMMARY & PROCESS STATUS	.4
3	ENGAGEMENT METHODS	.5
4	WHO TOOK PART	.7
5	WHAT WE ASKED	.8
6	WHAT WE HEARD	.9
7	FREQUENTLY ASKED QUESTIONS DOCUMENT	L2
8	CONCLUSIONS	L3
ΑT	TACHMENT A	L4

## 1 ENGAGEMENT FINDINGS

With the launch of the Prairie Gateway Area Structure Plan (ASP) project, the County sought out the public's initial questions and concerns to influence the next stage of public engagement and to form a Frequently Asked Question (FAQ) document to be posted on the project webpage. The public provided their questions and comments through an online survey posted on the County's website and by calling and emailing the Project Team. This Engagement Summary presents the results of feedback received. Along with other planning policy and technical considerations, this information will be a guiding factor in the creation of the ASP.

The intent of the survey was to identify topics of concern and questions that could be addressed and inform the ASP and next stages of engagement. The survey questions were based on topics of concern raised during engagement for the previously proposed Shepard Industrial ASP. Feedback was requested on the topics of concern, with the option to submit further topics. Additionally, the survey provided an option to submit comments and questions. Differing views were often expressed in the feedback and verbatim comments are included in Section 6. The key areas of concern have been summarized below.



#### **Traffic**

Residents expressed traffic concerns relating to roads that already have high traffic volumes. There are also concerns specific to industrial traffic and how heavier vehicles may impact the area by affecting road infrastructure, producing noise, and reducing safety.

#### Noise

Many people expressed that noise from industrial uses and traffic may lower their property value. Residents also hope there will be noise barrier plans in the ASP.

## Servicing

Lack of confidence among some residents that infrastructure (transportation, servicing, etc) will be upgraded appropriately to accommodate new development. Some residents are also concerned about flooding/drainage issues.

## Lighting

Residents expressed a concern with the impact of lighting, however, there were no direct comments provided.

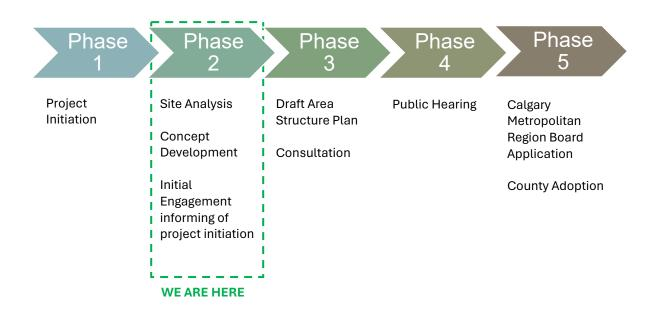
### Safety

Residents expressed the importance of upgraded/new traffic lights due to the unsafe environment of increased semi-truck traffic. Roads upgrades were also addressed as roads may be impacted with heavier traffic.

#### PROJECT SUMMARY & PROCESS STATUS 2

The project started in 2020 as a draft for an applicant-led ASP located in the Shepard area. This Plan included 747 hectares (1,847 acres) of land in the southeast sector of Rocky View County, located north of the Canadian Pacific Kansas City (CPKC) Rail mainline. A portion of the Plan falls within The City of Calgary/Rocky View County Intermunicipal Development Plan area and is identified as a Growth Corridor for The City of Calgary. The proposal was ultimately put on hold in 2021 pending discussions with The City regarding their objections. The City later in 2021 proposed to annex lands that included the proposed ASP area.

In January 2023, Rocky View County and The City of Calgary agreed to work collaboratively on the Prairie Gateway Economic Initiative with the support of the Shepard Development Corporation. Jurisdiction of the Plan area would remain with Rocky View County. The initiative would facilitate a new industrial corridor with joint municipal investments and benefits. The initiative focuses on the area proposed for the draft 2020 Shepard Industrial ASP now includes adjacent Canadian Pacific Kanas City (CPKC) land. The draft 2020 Shepard Industrial ASP will be revised and renamed the Prairie Gateway ASP.



## 3 ENGAGEMENT METHODS

Initial engagement was designed to raise awareness of the planning proposal, encourage participation using appropriate engagement methods and tools, and respond to various audiences. This will help to identify opportunities, issues, and concerns through the public engagement, which will help shape the content of the plan. Updates to the County website, mailouts to residents, and an online survey helped to engage residents in this initial phase of engagement.

#### Webpage

A webpage was created on the County's website to launch the Prairie Gateway ASP project. The webpage will receive updates throughout the project, including status updates and current information. The launch of the website triggered an email that notified residents and businesses in the area of the proposed ASP. The webpage includes:

- An introduction to the project, project background, and how we got here (information about Shepard Industrial ASP and Annexation);
- Links to related County and City webpages;
- Timelines of the project, process, next steps, and opportunities for engagement/input;
- An option to sign up for the project contact list;
- Project team contact information to submit comments or ask questions; and
- A sign up for the subscription list that provides updates on the project.

To date, 18 individuals have signed up to the subscription mailing list. In addition, 1 email as well as 3 calls were received for general inquiries about the initial stages of the ASP.

#### Mailouts

A letter was mailed out to the ASP area landowners, annexation area landowners, and adjacent landowners to inform the launch of the project. The letter provided an introduction to the project, the address to the new project webpage, notification of the initial survey on the webpage, how to provide questions and comments, and contact information for the project team.

#### Surveys

A survey was open from October 13, 2023, to November 03, 2023, as the primary method of providing input for the initial engagement. All public engagement participants were directed to provide their feedback through the survey or by contacting the Project Team via email or phone. In total, 13 responses to the survey were received.

The survey was advertised on the Prairie Gateway ASP webpage on the County's website.

#### Further Opportunities

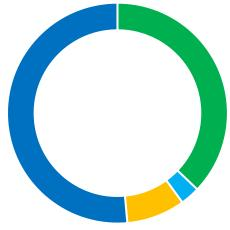
The project webpage will be updated with more opportunities for the public to get involved. It is expected that two open houses will occur. The first open house will be to provide an update on progress and an opportunity to speak with the Project Team. The next open house will be to present the draft ASP and collect feedback to inform revisions. A public hearing will be scheduled at a later date.

## WHO TOOK PART

As all public engagement participants were encouraged to provide their feedback through the survey, we assume the interests indicated by respondents roughly reflects that of all participants. Participants have helped the County to understand the publics topics of interests/concerns.

#### Attendance numbers:

- Survey (13 reponses)
- Emails (1 response)
- Calls (3 phone calls)
- Subscription Sign Up (18 responses)



#### WHAT WE ASKED 5

The survey questions were determined by previous engagement results from the Shepard Industrial ASP. This informed the topics of concerns provided in the first question. The survey included a combination of a qualitative questions to gauge the scale of support with a freeform option for respondents to provide detail to support their response or ask further questions. The general survey consisted of the following:

1. Please check all items that related to your question(s) and/or concern(s) from the list below.

Participants could choose from the following: I have no concerns, Servicing, Wetlands, Traffic, Noise, Lighting, Flooding, Safety, and Other (please specify). There was the ability to fill in other questions/concerns which participants added: land use and affordability, and own land adjacent.

2. Please list any questions you have regarding the Prairie Gateway Area Structure Plan project here. The questions will be collected to inform a Question & Answer document to be posted to the project webpage.

Participants were given the opportunity to ask questions in a freeform option or select that they had no questions at this time. A question summary is highlighted in the Engagement Summary section above.

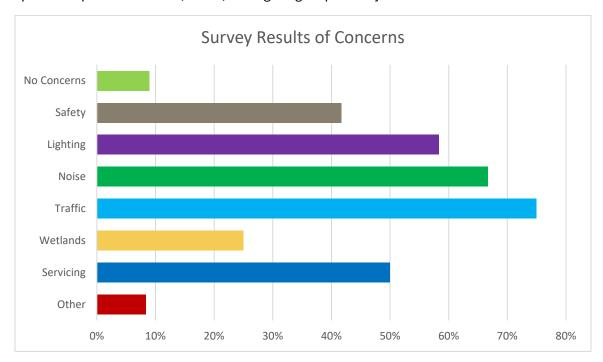
3. Please provide any initial comments you have regarding the Prairie Gateway Area Structure Plan project. These responses influence the next stage of public engagement.

Participants were given the opportunity to provide comments in a freeform option or select that they do not have comments at this time. Comments are summarized in the Engagement Summary section above.

#### WHAT WE HEARD 6

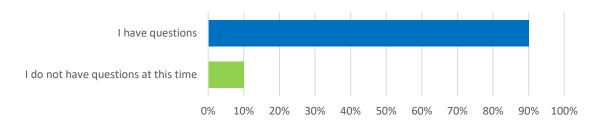
#### Question #1:

When asked to check all items that relate to participants question(s) and/or concern(s), the top three topics were traffic, noise, and lighting respectively.



#### Question #2:

When asked if participants had any questions regarding the Prairie Gateway ASP project, 90% said they do have questions. As seen in the verbatim quotes, 10 questions were submitted:



#### **Verbatim Ouotes:**

"Please provide RVC economic activity vs land-use inventory (occupied/vacant)?"

"What is the plan to control traffic volume? Recently allowed by industrial development NE of us have destroyed the roads and made driving very unsafe with semi drivers not understanding the rules of the road or not believing they apply to them."

"Do you plan to upgrade RR284? What is the source for water supply of this development, and how is waste water being managed?"

"How tall will the buildings/infrastructure be? It seems like it could block my view, negatively impacting my property value. We already deal with a high water table and flooding issues-running drainage or water towards us will not be beneficial. What assurances can be made to be sure it doesn't negatively impact existing properties and home?"

"Is this going to effect our property value?"

"Will this plan and approval process be used on other economic corridor situations such as RR33 / Springbank airport approval?."

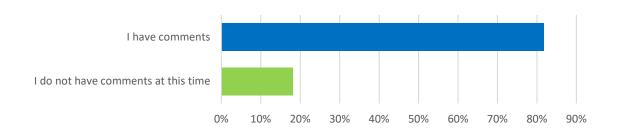
Is there going to be a noise barrier such as a berm to stop the noise affecting neighbouring residences. The rail yard in particular would need one on the south side."

"When will full traffic lights be installed on Glenmore and Range Road 283 to deal with the increased traffic. It's already way too unsafe to use that intersection."

"What is the plan with the area that was removed from the ASP. Traffic in that area is heavy and Glenmore Trail needs to be upgraded. When will that happen now that this area structure plan has changed."

#### Question #3:

When asked to provide initial comments regarding the Prairie Gateway ASP project, many comments were related to residential areas adjacent to the Plan area, as shown below:



#### **Verbatim Quotes:**

"Planning and Public Engagement needs to mitigate linear infrastructure impacts. Consider Social IRR."

"The only info I found on the site is the map. I need more information to start asking questions."

"We are not in support of this development."

"The county is accelerating a major development project, which is atypical for the area. The approval process appears inconsistent with our personal experience, where the county was unwilling to consider negligible developments on our property."

"Will RVC compensate land owners who no longer want to have residential designated land adjacent to this economic corridor?"

"Due to the large nature of the project and its impact on neighbouring residents, especially regarding resale potential and the devaluation of our properties, we should be compensated 200,000 to300,000 per household."

"I do not like this. The whole city is encroaching and the small rural homeowner has no way to protect the quality of life."

"They need to put lights up immediately to deal with the already increased traffic on Range Road 283 and Glenmore.

## 7 Frequently Asked Questions Document

Questions collected through the survey, emails, phone calls, and from engagement that occurred for the previously proposed Shepard Industrial ASP, all informed the Frequently Asked Questions (FAQ) document in Attachment A. The purpose of this document is to provide more detailed answers to specific questions, share this information with the public rather than individuals, and provide further information on topics of interest specific to the project.

## 8 CONCLUSIONS

The purpose of the initial Prairie Gateway ASP engagement was to understand topics of issues, concerns, and opportunities to inform the direction of future public engagement. The phase 2 engagement also helped to raise awareness of the project while encouraging participation using appropriate engagement methods and tools.

Looking at the survey results wholistically, it shows that traffic, lighting, noise, and safety were the most important topics to the respondents. Five comments of concern were raised about the potential increase in traffic and what safety measures could be implemented for road maintenance and infrastructure upgrades. Concerns of decreasing property values was mentioned four times throughout the survey. One comment highlighted potential measures to mitigate noise that will occur from industrial properties as well as the railway. These concerns have helped the County to plan for future public engagement related to the Prairie Gateway ASP.

As the project continues to move forward, new opportunities for public engagement will arise. Updates will be provided via mailouts and/or website updates on specific engagement opportunities.

## ATTACHMENT A

## Frequently Asked Questions

## Prairie Gateway Area Structure Plan November 2023

Question	Answer
History	/ Context
Given that Shepard Development Corp. and the County are collaborating, is this Area Structure Plan (ASP) guaranteed approval?	The Prairie Gateway ASP is not guaranteed approval. Although Council has shown interest in the project, the proposed ASP will be evaluated against existing plans for the area, which include the Rocky View Calgary /Intermunicipal Development Plan[link]. Council will weigh the proposal against the public interest to make a fair and balanced decision.
	Council will also consider.
	if the Plan and associated costs makes economic sense, and
	does the Plan address negative impacts.
What is the role of The City of Calgary in this Area Structure Plan (ASP)?	Rocky View County, The City of Calgary, and Shepard Development Corp. are collaborating on technical issues and policy writing. While this is a collaborative process, the Prairie Gateway ASP will be a County document.
	The City of Calgary may provide water/wastewater services to the project area. The project team is investigating routing and cost.
How long has this plan been underway and how was continued work on the Area Structure Plan (ASP) authorized?	This area has been identified as future Industrial area in the Rocky View County/City of Calgary Intermunicipal Development Plan that was adopted in 2012.
	On July 28, 2020, County Council approved a Terms of Reference for an applicant-led Area Structure Plan (ASP) located in the Shepard area.

	Shepard Development Corp. led the development of the proposed Shepard Industrial ASP.	
	On June 29, 2021, County Council held a Public Hearing to consider the proposed Shepard Industrial ASP. The proposal was put on hold pending discussions with the City regarding their objections.	
	In July 2023, the City and County approved a Terms of Reference for the Prairie Economic Gateway initiative, which provided a roadmap for the parties to collaboratively plan the area and re-boot work on the ASP.	
	The Terms of Reference also directed both administrations to explore sharing of costs and revenue.	
Is this a Rocky View County plan or a developer-led plan?	The Prairie Gateway ASP is being created in collaboration with The City of Calgary and Shepard Development Corp.	
Residential Questions		
MCII waa da ba waxaa da daa da da da waxaa da dabaha baaraa a 2		
Will roads be upgraded and when would this happen?	Transportation studies are ongoing to determine access. It is anticipated that Township Rd 232/114 Ave will be a major east/west connection to Stoney Trail. It is also likely that Range Rd 283 will provide access to Glenmore Trail. Both roads need upgrading. The type of upgrades and timing will be determined by the transportation review.	
How will natural areas and wetlands in the plan area be impacted by development?	anticipated that Township Rd 232/114 Ave will be a major east/west connection to Stoney Trail. It is also likely that Range Rd 283 will provide access to Glenmore Trail. Both roads need upgrading. The type of upgrades and timing will be determined by the transportation	

Will I get piped water and wastewater services to my home or business?	Piped services open up servicing options other areas by bringing water and wastewater mainlines into the area. However, in the County service is focused on the Area Structure Plan area, where the Developer would be required to pick up the cost of service and infrastructure.  The City is assessing whether piped services to this area would open up other servicing areas and whether the costs can be justified.
Are interim solutions such as wells or cisterns being considered for the site?	All servicing solutions are being explored; however, Regional Policy and Developer interest is focused on bringing services into the area as soon as it is feasible.
Land Use	
What is the land going to be used for?  Do these uses differ from the previously proposed Shepard Industrial Area Structure Plan (ASP) uses?  What will happen to the draft Shepard Industrial ASP?	Like the Shepard Industrial area ASP, the Prairie Gateway ASP will support warehousing, light to medium industry, and possibly some heavy industry.  The Prairie Gateway ASP will replace the previously proposed Shepard Industrial ASP.
How did you choose the Area Structure Plan (ASP) area?	The general area was identified as a future Industrial area for The City in the Rocky View County/City of Calgary Intermunicipal Development Plan, which was adopted in 2012.
	Shephard Development Corp. approached the County with the wish to develop their lands that are adjacent to the Canadian Pacific Kansas City (CPKC) mainline railway that extends uninterrupted to Mexico.
	Proximity to the rail line is an important consideration for economic growth in the region. It provides an opportunity for a rail served industrial park with spur lines connecting directly to warehousing.

What is the plan with the area that was removed from the Area Structure Plan (ASP)?	No area was removed from the originally proposed Shepard Industrial ASP, in fact, the ASP area has been extended to the south down to the rail line. [Shepard-Industrial-ASP-DRAFT-June2021-Redline.pdf (rockyview.ca)].  If you are referring to the area that was in the annexation discussion, this question is discussed below.
Can my land be included in the Area Structure Plan (ASP) area?	The Prairie Gateway ASP area is fixed and would likely only be expanded (or contracted) for technical reasons. The ASP area has some natural boundaries to the south (rail line), to the north by a utility corridor, and on the west by the boundary with the city. Overall, the ASP area is of significant size and will take many years to build out.
	However, Plan approval does open the potential for additional development once there is market demand. It does so by bringing services into the area and recognition in the Calgary Metropolitan Region Board Growth Plan that this is an economic development area.
Will the plan allow for residential development?	The intent of the Prairie Gateway ASP is to support the development of a regional industrial, business, and employment hub. To minimize potential impacts on adjacent properties, new residential development is not envisioned within the plan area.
	Existing uses within the ASP boundary may continue until development of those lands to another use is deemed desirable by the landowner and that use is aligned with the policies of the ASP.
What other land uses have been planned nearby? (Context question)	Planned areas nearby include a proposed solar farm to the east, industrial to the west within the city, existing industrial and agricultural parcels to the north, and existing residences to the southwest. The Janet Area Structure Plan (ASP), which is also a largely industrial focused plan, is just north of Glenmore trail.

Does County have non-residential land use inventory? How does County match economic activity to land use?

The County has recently conducted a County-wide Industrial and Commercial Growth Assessment, which can be found here: <a href="Appendix">Appendix</a> B - County-Wide Economic Assessment.pdf (rockyview.ca).

The County also has a Commercial and Industrial Land Study (2018) and is currently creating an updated land use inventory, which will be available to the public upon completion.

Land uses are influenced by higher level planning documents, such as the Calgary Metropolitan Region Board (CMRB)Regional Plan, which guides the type and location of growth in the region.

The Rocky View County/City of Calgary Intermunicipal Development Plan also directs growth and land uses. For example, the Prairie Gateway ASP is within an area identified as a future industrial area in this Plan.

Further, the County Plan sets direction for growth by identifying areas where high-level types of land uses should occur. These planning documents, in conjunction with the above-mentioned assessments, are used to determine appropriate locations for land uses in ASPs.

#### Annexation

I was in the annexation, but I am not in the Area Structure Plan (ASP) area. What does this mean for me?

The annexation process is paused to see if the two municipalities can collaborate on an ASP and an agreement to share costs and benefits. If they are unsuccessful the annexation process may be revived.

If the Prairie Gateway ASP is approved, the two municipalities may examine how they can extend this collaborative planning to the lands that were part of the annexation discussion.

#### Roads

Will there be trails for bike paths in the project?

The Area Structure Plan (ASP) area will identify opportunities for connections to the larger Regional Pathway system, including parts of

	The City of Calgary's existing and planned trail network immediately to the west.
How will trucks get to the site?	It is anticipated that Township Road 232 and Range Road 283 will be the primary corridors for east-west and north-south traffic. Additional east-west and north-south connections will be planned within the Plan area. This will be further refined through additional smaller and detailed plans.
Will there be increased train traffic?	The proposed development is located on the main Canadian Pacific Kansas City (CPKC) rail line. The project will likely increase rail traffic and have local operations that shunt cars. The amount is dependent on use of the land by CPKC to develop a rail to truck facility. Other increases in traffic would be related to a growing economy and the need to transport goods via rail.
What is the plan to control traffic volume? What roads will be upgraded and when?	Transportation studies are ongoing to determine required access. It is anticipated over time that Township Road 232/114 Ave will be a major east/west connection to Stoney Trail. It is also likely that Range Road 283 will provide access to Glenmore Trail. Both roads need upgrading. The type of upgrades and timing will be determined by the transportation review.
When will full traffic lights be installed on Glenmore and Range Road 283 to deal with the increased traffic?	Transportation studies are ongoing and will determine if Range Road 283 will provide access to Glenmore Trail. The need for traffic lights will be assessed as part of the study.
Who regulates rail?	Transport Canada regulates rail in Canada. Transport Canada develops and implements policies and regulations, and administers the <i>Railway Safety Act</i> . The department conducts approximately 40,000 railway safety inspections every year. The <i>Railway Safety Act</i> can be found here: Railway Safety Act (justice.gc.ca).  Jurisdiction over what happens in a rail yard rests with Transport Canada and not the County.

Servicing	
What is the source for water supply of this development, and how is wastewater being managed?	The working assumption is water and wastewater services will be supplied by The City of Calgary. Technical studies are ongoing to determine the best routes and cost.
Impacts	
Why is the industrial land use going ahead?	In 2011 Rocky View County/City of Calgary Intermunicipal Development Plan (IDP), identified this area as a long-term industrial growth area for The City of Calgary.
	The reasons this use is thought to be appropriate are proximity of the regional highways (Glenmore and Stoney) and rail line, planned industrial planning uses to the west, and an approved solar farm to the east.
What are the hours of operation of the site?	Specific developments and uses for the majority of the Area Structure Plan (ASP) area will be identified through further discussions with the developer and future Local Plan application(s). Depending on demand, operations could be 24 hours a day.
I live near here; will I be impacted by noise or light? Is there going to be a noise barrier such as a berm to stop the noise affecting neighbouring residences?	Policies within the Prairie Gateway ASP will address lighting and other impacts. Detailed lighting and noise reduction requirements will occur at later planning when smaller area Local Plans are developed.
How tall will the buildings/infrastructure be?	We are in the initial stages of the project and a draft Area Structure Plan has not yet been produced, however, as per the Land Use Bylaw the maximum building heights allowed for Industrial districts is 20 m.
Will the County compensate landowners who no longer want to have residential designated land adjacent to this economic corridor?	Unfortunately, the County cannot compensate landowners adjacent to this area; however, the Prairie Gateway ASP will address lighting and other nuisances that may impact those within and adjacent to the

	plan area, with potential for more requirements at later stages in the process.
Is this going to affect our property value?	We cannot determine whether property values in the area will change.
	There may become benefits, such as upgraded roads, potential transit connections, pathways and trails, employment opportunities, etc. that some may think beneficial.
Area Structure Plan Questions (Document / Technical)	
nat is Canadian Pacific Kansas City Rail (CPKC) involvement in this ea Structure Plan (ASP)?	CPKC has no direct involvement in the project development.  CPKC is evaluating several rail to truck sites across North America. If
	the ASP is approved, they and/or a third party operator would be involved in the spur line design and bringing investment opportunities to the project.
What is Shepard Development Corp. (SDC) role in this Area Structure Plan (ASP)?	The Prairie Gateway ASP is a collaborative project between Rocky View County, The City of Calgary, and the Shepard Development Corp (SDC). SDC is paying all the technical costs to develop the ASP. The City and County are writing the Plan polices to conform to the County's Municipal Development Plan (the County Plan) and the Calgary Metropolitan Region Board (CMRB) Growth Plan.
What is the approval process?	The approval process is the same as other ASPs. Council must give it
Does the plan have to be approved by the City of Calgary?  Is there a regional approval process?	1 <sup>st</sup> and 2 <sup>nd</sup> readings and a public hearing. The Plan is then referred it to the Calgary Metropolitan Region Board (CMRB) for their approval.
	From there, the ASP will be brought back to County's Council for 3 <sup>rd</sup>
Will this process of creating an Area Structure Plan (ASP) be used elsewhere in the future?	reading approval. The Plan does not need to be approved by The City of Calgary, but before it is brought to County Council, The City may provide a letter of support from their Council.
	While we do not know if there will be further economic initiatives or collaborative projects between the County and neighbouring

	municipalities, this process could set the stage for future collaborative projects.
What technical studies have been completed to support the Plan?	The following studies were completed in preparation of the Shepard Industrial Area Structure Plan (ASP):
	Traffic Impact Assessment;
	Biophysical Impact Assessment;
	Master Drainage Plan / Stormwater Management Report;
	Water / Sanitary Servicing Study; and
	Historical Resources Overview.
	These studies are currently under review and will be revised to accommodate changes to the ASP area and servicing strategy.
	In addition, The City is evaluating water and wastewater servicing through City infrastructure.
Who is the final decision maker and what do they consider?	Ultimately, this is a County Area Structure Plan (ASP), and will be approved by County Council as the Planning Authority. The County is closely collaborating with The City of Calgary throughout the process. In addition, this project will require subsequent regional approval by the Calgary Metropolitan Region Board (CMRB).
When will more detailed planning and design take place and can I be involved in reviewing those plans?	If the Prairie Gateway ASP is approved, more detailed design and planning would be expected shortly after its approval through a Local Plan. Opportunities for additional engagement will be available through the preparation of any Local Plans for the ASP area.
What are the timelines associated with this project?	Anticipated timing for a final Prairie Gateway ASP document to be presented to Rocky View County Council in 2024. The specific timeline is currently being developed. Several opportunities to engage with the project team will be provided prior to the Council date.

What are the next steps and how can I get involved?	There will be future engagement opportunities as the project progresses. On the project webpage, you are encouraged to sign up to receive regular project updates and follow the projects process, or contact us at planning_policy@rockyview.ca or 403-230-1401 for questions, updates or further information.
---	---